



Candler Road Arterial Rapid Transit (ART)

October 2022



Agenda


- Welcome and Introductions
- What is Arterial Rapid Transit (ART)
- Project Background
- Candler Road ART Overview
- Project Timeline
- Discussion





Candler Road ART – Virtual Meeting Format

- Event Time: 6:00pm 8:00pm
- Please use the **Q&A Section** to submit your project specific questions or comments. We will address as many questions/comments as time will allow.
- Your input is welcomed. Please participate in the POLL QUESTIONS!
- If you miss any details during the presentation, it will be posted on MARTA Candler Road ART's project website.
- For additional information on the MARTA Candler Road ART project visit, <u>https://www.itsmarta.com/candlerART.aspx</u>





What is Arterial Rapid Transit (ART)?



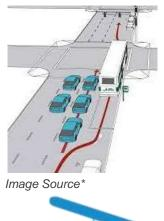
Fast, frequent service on existing highdensity, mixed-use arterial corridors



Traffic signal priority



Short wait times



Queue jump lanes



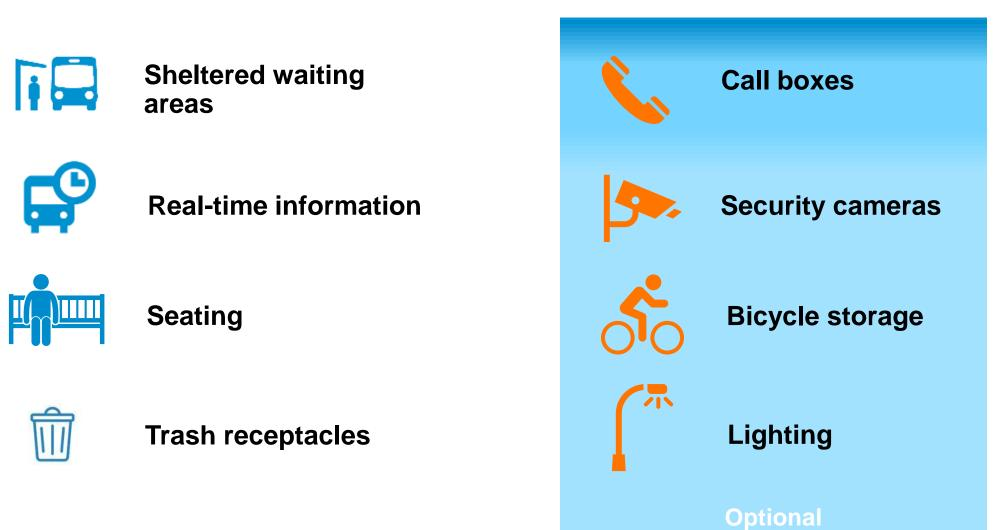
Operated in mixed-traffic with other vehicles



Enhanced amenities

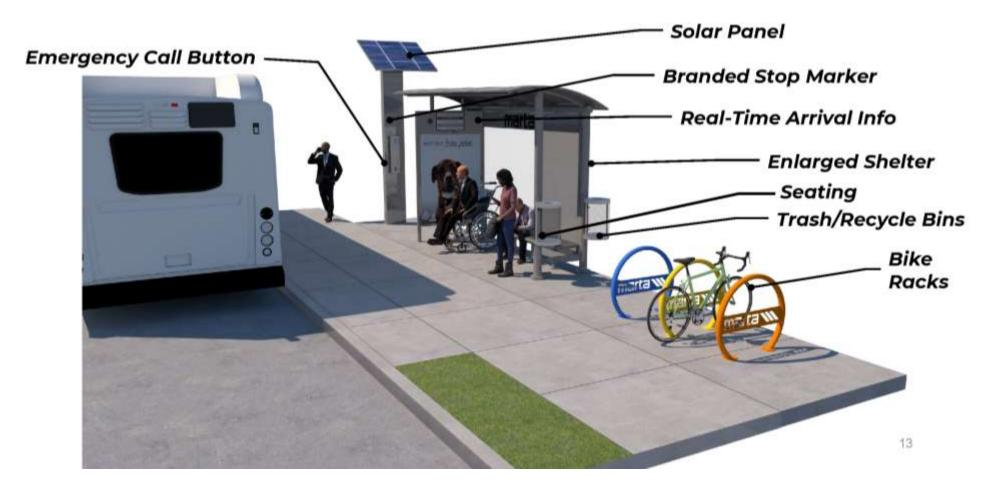


ART Amenities





Stop Amenities







Minneapolis, MN




-Trai

Examples of ART Stops



Benefits of ART

- Faster boarding
- Reduces travel time
- Increases transit reliability
- Improves safety
- Creates connections
- Reduces Greenhouse Gas (GHG) and local air pollutant emissions





DeKalb County Arterial Rapid Transit

- DeKalb Transit Master Plan (2019)
 - Candler Road ART funded
 - Buford Highway ART funded
 - Implementation in 2024
- MARTA delivering through 15th Amendment
 - Extends full penny sales tax through 2057
 - Provides secure funding stream for ART projects
- Current Activity
 - Conceptual station design for both projects
 underway
 - Outreach
 - Coordination with GDOT





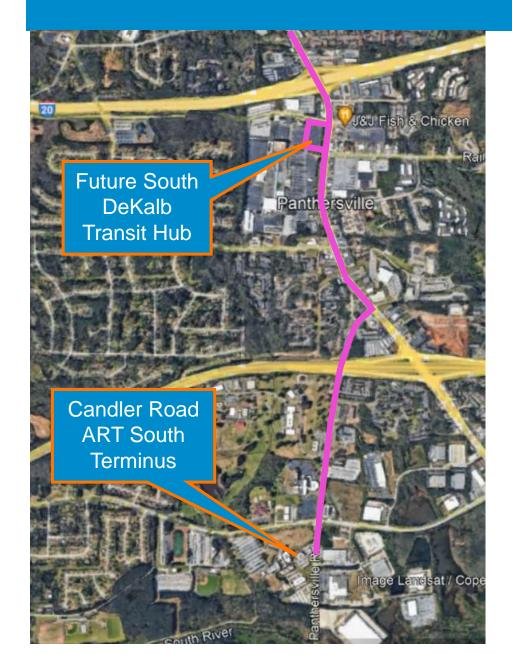
- The project is intended to connect the area near the Georgia State Perimeter College-Panthersville Campus to either the Avondale or Decatur MARTA Rail stations
- The project serves the Decatur area and provides mobility choices in and around Candler Road in unincorporated DeKalb County
- The Candler Road ART will include a stop at the future South DeKalb Transit Hub, located at South DeKalb Mall on Candler Road.





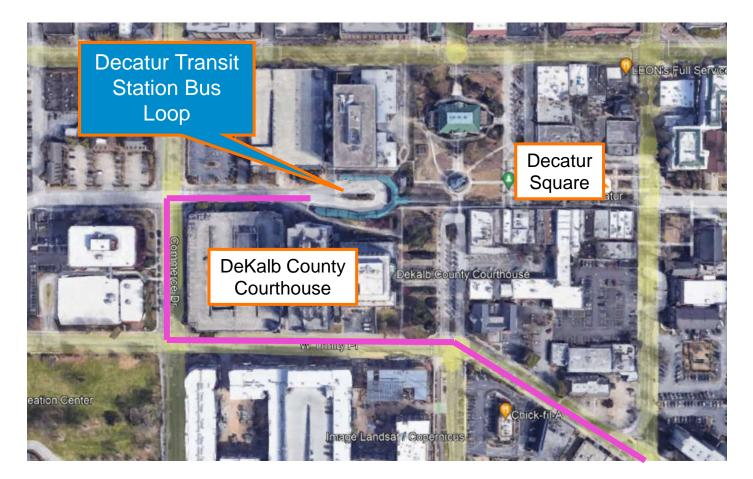
- Southern Terminus
- Georgia State/Perimeter College-Panthersville Campus





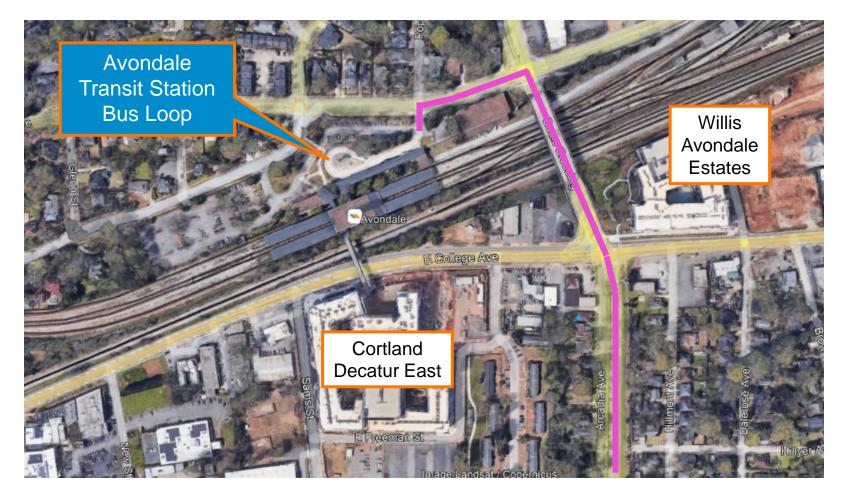


• Northern Terminus – Decatur Alternative





• Northern Terminus – Avondale Alternative






Terminus Stations – Pros & Cons

Decatur Station Alternative:

- Pros:
 - Connection to the busy activity center of Downtown Decatur
 - Most direct route from the GSU Panthersville south terminus
- Cons:
 - Congestion in downtown Decatur at peak commuting times

Avondale Station Alternative:

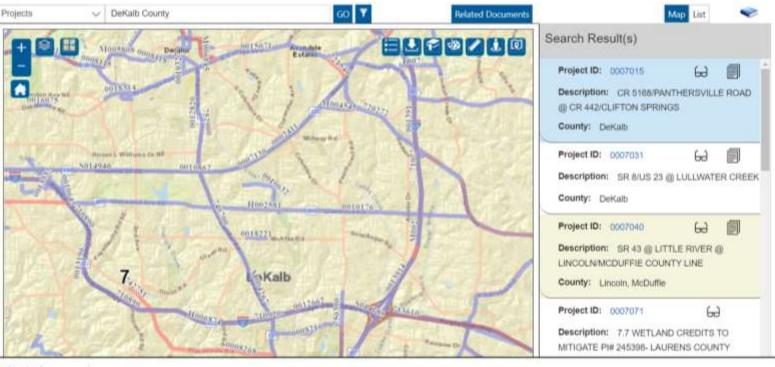
- \circ Pros:
 - Less traffic at peak hours at critical intersections
 - Access to businesses and stores along Memorial Drive
 - Kroger and CitiCenter Kroger Plaza businesses
 - Avondale Walmart
- Cons:
 - Avondale Station is not an activity center
 - Less direct route from the GSU Panthersville south terminus





Coordination with Other Projects

- South DeKalb Transit Hub
- I-285 Express Lanes
- South DeKalb Transit Initiative
- Indian Creek MARTA Station Renovations
- Indian Creek and Kensington MARTA Station Transit-Oriented Development (TOD) Studies
- GDOT Projects

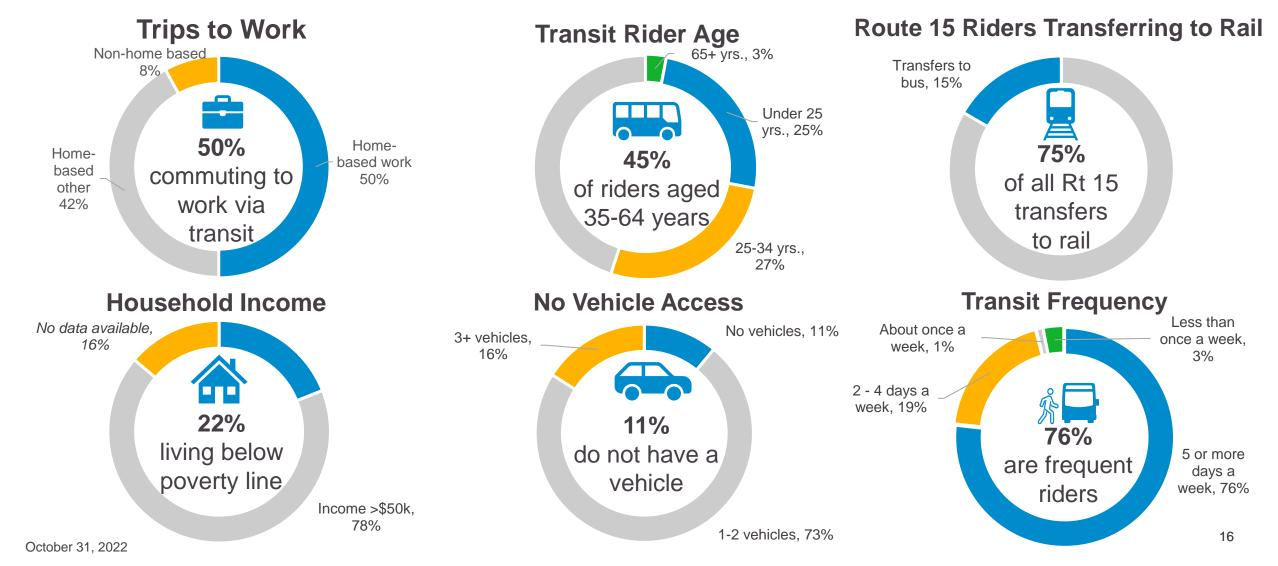


DOT Projects.html

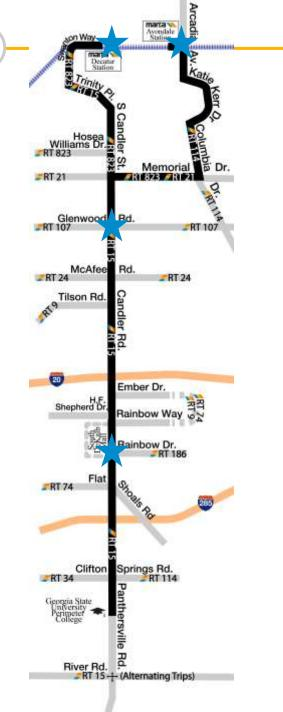


Source: ACS (2015-2019); CTG/ETC Institute Route 15 On-Board Survey (2019)

Study Area Characteristics







Current Ridership

Route 15 2019 Ridership

Weekday	3,000	
Saturday	1,897	(63% of weekday)
Sunday	1,582	(53% of weekday)

Route 15 Current Travel Speeds

- Average run time: 25-29 minutes
- Calculated average speed: 14-16 mph

Top Transfer Location



ART Stop Locations: Criteria and Methodology







Ridership

- Existing highridership; highneed locations
- At least 25 daily riders

Stop Spacing

- 1/4 mile to 1/2 mile
- Walkability and connectivity

Land Use

- Current
 destinations
- Future developments

Constructability

- Available space; utilities; private properties
- Coordination with other projects

Л

Safety

 Stop locations near flashing crosswalks and signalized intersections



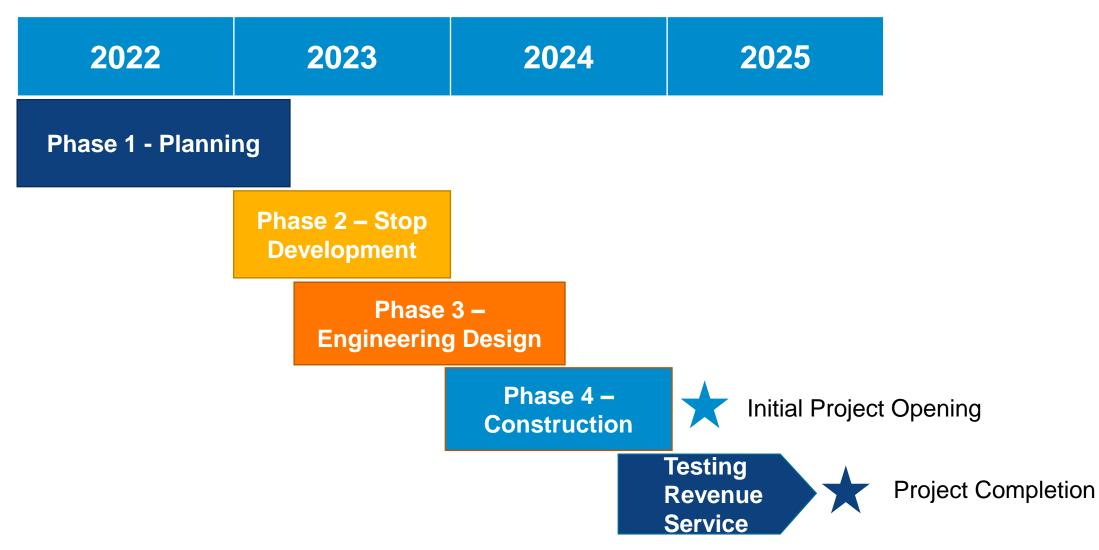
Stop Spacing Discussion:

	Existing Route 15 Service	1/4 mile spacing	1/3 mile spacing	1/2 mile spacing
Number of Stops	45	Decatur Terminus: 29 Avondale Terminus: 36	Decatur Terminus: 23 Avondale Terminus: 27	Decatur Terminus: 15 Avondale Terminus: 21
Frequency	20 Minutes During Peak Hours	15 Minutes During Peak Hours	15 Minutes During Peak Hours	15 Minutes During Peak Hours
Picks up at Top Transfer Locations?	Yes	Yes	Yes	Yes
Population Served	13,677	Decatur Term.: 12,137 Avondale Term.: 12,330	Decatur Term.: 11,648 Avondale Term.: 11,499	Decatur Term.: 9,894 AvondaleTerm.: 10,457
Served Weekday Ridership	3,000	Decatur Term.: 2,616 Avondale Term.: 1,622	Decatur Term.: 2,616 Avondale Term.: 1,622	Decatur Term.: 2,545 Avondale Term.: 1,558

Note: Route 15 serves areas south of the GSU-Panthersville campus, where the Candler Road ART will not operate. This accounts for a significant portion of the differences in Population Served.



Delivery Timeline





We Want to Hear From You!

- Please take a moment to participate in our brief Candler Road ART survey.
- Use the QR code on the right to navigate to the online survey – your answers will help us better understand how you use transit and how the Candler Road ART can benefit you.







Discussion

Contact us:

Misikir Mengistu Project Manager I MARTA Office of Transit System Planning 2424 Piedmont Rd NE Atlanta, GA 30324-3330 candler@itsmarta.com



Thank You

